

Leadership Group Meeting

October 27, 2011







Agenda

- 1. Finalize Future Land Use Map
- 2. Recap Focus Group Meeting
- 3. Transportation Discussion





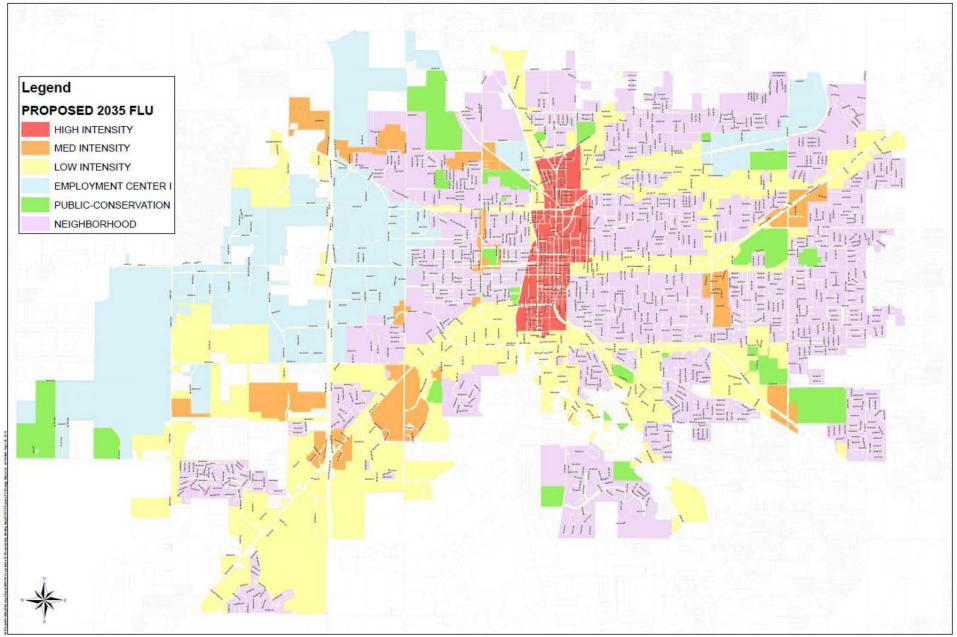






Future Land Use Map

- Presented to City Council on October 4
- Staff made minor revisions for compatibility







2. Recap Focus Group Meeting

- Local attorneys, developers, and engineers
- Vision -> Proposed Future Land Use Map -> Next Steps





3. Transportation Discussion

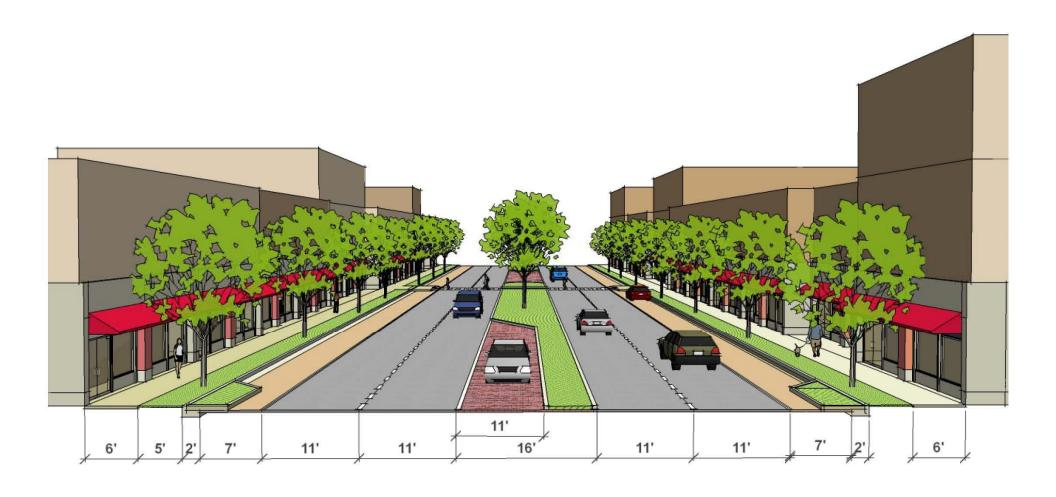
- Conceptual roadway cross sections presented to City
 Council on October 4
- Goals: Improve safety and provide continuity of theme and appearance in the Public Realm
- Council encouraged further evaluation to remove barriers and increase connectivity



Alternative Roadway Section #1 for SR-40 through Downtown



Alternative Roadway Section #2 for SR-40 through Downtown



Alternative Roadway Section for Pine Ave





Transportation Discussion

- Coordination meeting with Assistant City Manager, City Engineer, and TPO Director
- Challenges:
 - Moving infrastructure
 - Access and visibility for businesses
- Prioritize Roadway Projects: Must consider policies, physical improvements, and capital expenditures
 - 1. SR-40 corridor
 - 2. Pine Avenue corridor
 - 3. Magnolia / 1st Avenue corridors*

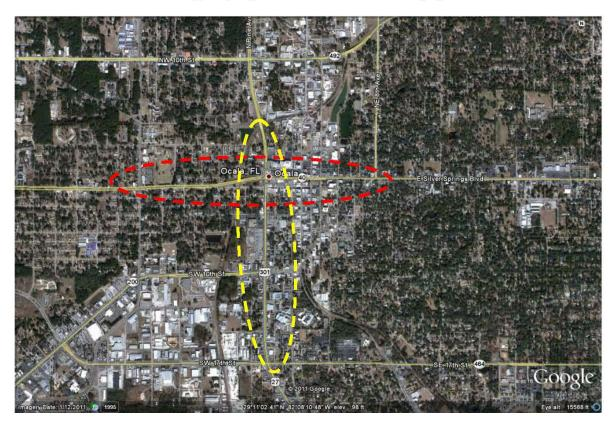
*Eligible for federal funding for streetscape improvements



Corridor Study Areas



- SR-40: From MLK Blvd (W) to 8th Ave (E)
 - Study Area will include all of Croskey Commons district from West Ocala Community Plan
- Pine Ave: from base of bridge (N) to SW 17th St (S)







Transportation Next Steps

- Continue coordination between City Departments
- Analysis of current and future trips (productions and attractions)
- Meet with FDOT to begin discussions
- Prepare policies for Complete Streets and Road Diets for the Comprehensive Plan Transportation Element





Other Meetings?

- What other groups should we meet with?
- Public Workshop on December 15





Walkability Study

- Draft report prepared by RCLCO
- Evaluating strengths and opportunities
 - Are you connected to a sidewalk?
 - Can you walk to multiple places?
 - Grocery Store
 - Pharmacy
 - School
 - 。 Church
 - 。 Etc
 - What Value does this create for the City?



West Ocala Community Plan Leadership Group Update



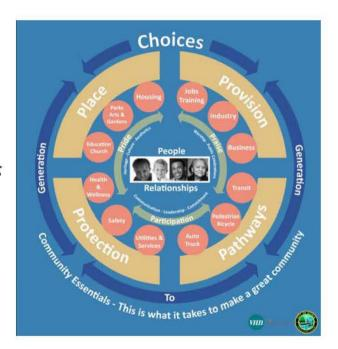




Purpose for the West Ocala Community Plan

- To establish a foundation for decisions for tomorrow through 2035
- To establish community priorities
- To describe what the Community wants to look like
- To huild community narticination, consensus

- Preserving the History and Culture of West Ocala as part of a diverse and vibrant Community
- To reconnect people, neighborhoods and community





Who has helped make this Plan?

- RESIDENTS OF WEST OCALA
 - 1WEST OCALA TOWN HALL MEETING
 - 3 COMMUNITY-WIDE WORKSHOPS
- COMMUNITY GROUPS
 - BARBARA WASHINGTON SENIOR ACTIVITY CENTER
 - CITY OF OCALA ENTERPRISE ZONE
 - FAMILY RESOURCE CENTER
 - GOVERNOR'S WEST OCALA NEIGHBORHOOD REVITALIZATION COUNCIL
 - HOWARD MIDDLE SCHOOL STUDENTS
 - MINISTERIAL ALLIANCE
 - NAACP
 - OCALA HOUSING AUTHORITY
 - PHOENIX RISING
 - POINCIANA HEIGHTS TASK FORCE
- WEST OCALA COMMUNITY PLAN STEERING COMMITTEE MEMBERS



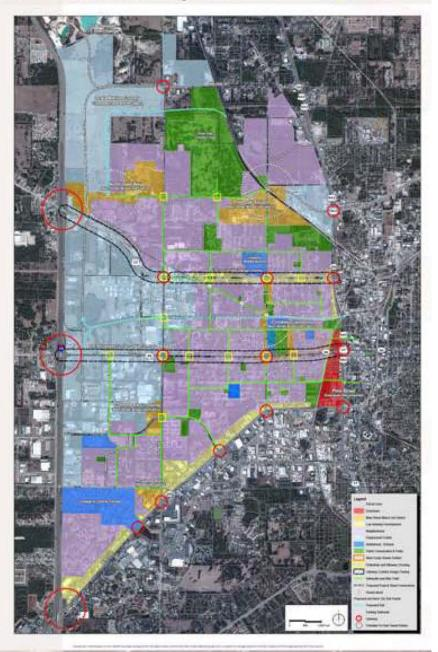






Major Organizing Components


- Neighborhoods
- 6 Named Mixed Use Districts
 - Croskey Commons Main Street Mixed Use District
 - Pine Oak Square Main Street Mixed Use District
 - North Gate Way Main Street Mixed Use District
 - Cotton Park Crossing Main Street Mixed Use District
 - College Park Mixed Use District
 - Pine Street Downtown District Re-connected (Names as recommended by Steering Committee can be changed)
- Employment Centers
- Gateways & Corridors
- Schools
- Parks and Trails
- Roads
- Purpose, Principles & Recommendations
- Community Essentials Diagram





Major Organizing Components

- Neighborhoods
- 6 Named Mixed Use Districts
 - Croskey Commons Main Street Mixed Use District
 - Pine Oak Square Main Street Mixed Use District
 - North Gate Way Main Street Mixed Use District
 - Cotton Park Crossing Main Street Mixed Use District
 - College Park Mixed Use District
 - Pine Street Downtown District Re-connected (Names as recommended by Steering Committee can be changed)
- Employment Centers
- Gateways & Corridors
- Schools
- Parks and Trails
- Roads
- Purpose, Principles & Recommendations
- Community Essentials Diagram







Intent













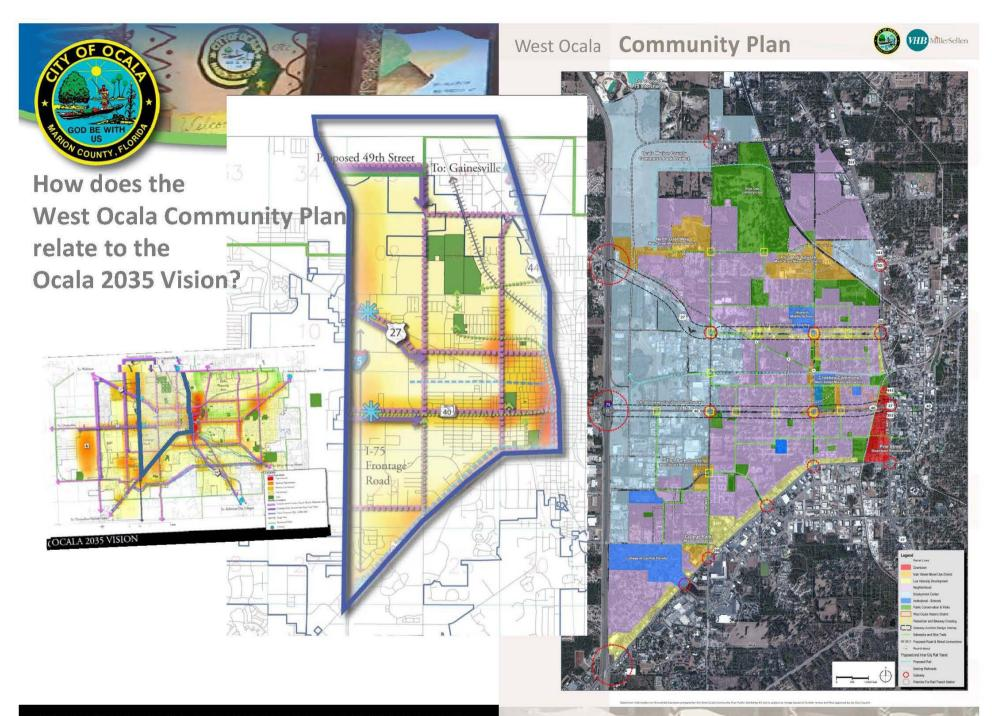














- November 2011
 - Steering Committee presents recommended Plan at a City Council Workshop Nov 8,2011

30

- December 2011
 - Steering Committee presents recommended Plan at a City Council for approval (Public Hearing)
- 2012
 - Inclusion of West Ocala Community Plan Future Land Use Map and related policies in Adoption of City's Comprehensive Plan Amendments (Public Hearings)



Questions



Downtown Core

- One-way roads
- Turning Movements
- Landscape Design
- Narrowing lanes
- Road Diets
- Gateway Features



